Pt. SW/4 S17-T26S-R1W

EASEMENT MODIFICATION AGREEMENT

This agreement hereby modifies and amends the following easement(s) recorded in <u>Sedgwick</u> County, Kansas:

- 1. The easement dated <u>05-22-2006</u> recorded as DOC.#/FLM-PG:<u>28886315</u>;
- 2. The easement dated <u>05-22-2006</u> recorded as DOC.#/FLM-PG:28886316;
- 3. The easement dated <u>05-22-2006</u> recorded as DOC.#/FLM-PG:28886317;

(each of which is incorporated herein and referred to individually and in any combination as the "Permanent Easement"), only with regard to Grantor Real Property (defined below) expressly identified in this Agreement to be modified. This agreement and its contents shall not in any way modify, amend, vacate or affect the Permanent Easement on other property.

For and in consideration of the mutual covenants contained herein and other good and valuable consideration, the receipt and sufficiency of which are hereby acknowledged, The City of Maize, Kansas, a municipal corporation, ("Grantor") and KANSAS GAS AND ELECTRIC COMPANY, a Kansas corporation, a wholly owned subsidiary of Westar Energy, Inc., its successors, assigns and lessees, ("Grantee") do hereby modify and amend the terms and conditions of the Permanent Easement in, along, under, across, and over only the real property owned by Grantor upon which is located the Right of Way (defined below), such real property referred to as "Grantor Real Property" and described as:

A parcel of land in the Southwest Quarter of Section 17, Township 26 South, Range 1 West, Sedgwick County, Kansas, more particularly described as: Beginning at a point 1,280 feet North and 179.76 feet East of the Southwest corner of Section 17, Township 26 South, Range 1 West; thence East a distance of 593.24 feet; thence North, a distance of 250 feet; thence Northwest with a deflection of 57 degrees - 16' to the left a distance of 231.8 feet; thence West with a deflection of 32 degrees - 44' to the left a distance of 503 feet to the highway right-of-way; thence South along said

16-EMA-W 13812-SG015.05 Page 1 of 6

138.12 - Gordon Evans to Maize Westar RES #: 16-046

The City of Maize, Kansas, a municipal corporation

highway right-of-way a distance of 265 feet; thence Southeast with a deflection of 43 degrees - 31' to the left a distance of 152.14 feet to point of beginning, except the 0.55 acres described as beginning at a point 1,280 feet North and 363 feet East of the Southwest corner of Section 17, Township 26 South, Range 1 West; thence North 130 feet; thence East 185 feet; thence South 130 feet; thence West 185 feet to point of beginning.

AND

A tract of land in the West half of the Southwest Quarter of Section 17, Township 26 South, Range 1 West of the 6th P.M., in Sedgwick County, Kansas and described as follows:

Commencing at a point on the West line, 1280.00 feet North of the Southwest corner of said Quarter Section, said West line having an assumed bearing of North 00 degrees 20 minutes 00 seconds West; thence North 89 degrees 40 minutes 00 seconds East; 130.14 feet to a point on the Northerly right of way line of K-96 highway, said point being the point of beginning; thence Northerly along said right of way line on a curve of 4753.75 feet radius to the left, an arc distance of 12.78 feet, with a chord which bears North 40 degrees 22 minutes 45 seconds West, 12.78 feet; thence North 89 degrees 41 minutes 00 seconds East, 48.00 feet along said right of way line; thence South 45 degrees 33 minutes 10 seconds East, 13.87 feet to a point 1280.00 feet North and 179.76 feet East of the Southwest corner of said Quarter Section; thence North 89 degrees 40 minutes 00 seconds East, 593.24 feet; thence South 00 degrees 20 minutes 00 seconds East, 400.00 feet; thence South 89 degrees 40 minutes 00 seconds West 341.98 feet to a point on said Northerly K-96 highway right of way line; thence Northerly along said right of way line, on a curve of 4753.75 feet to the left, an arc distance of 500.76 feet, with a chord which bears North 37 degrees 17 minutes 03 seconds West, 500.53 feet to the point of beginning.

AND

That part of the West Half of the Southwest Quarter of Section 17, Township 26 South, Range 1 West of the Sixth Principal Meridian, Sedgwick County, Kansas, lying north and east of the K-96 Highway right of way and south of a line described as commencing at the Southwest corner of said Southwest Quarter; thence north along the West line of said Southwest Quarter, bearing N 00°20'00" W, 1655.81 feet; thence N 89°42'47" E, 75.00 feet to a place of beginning; thence N 89°42'47" E, 503.00 feet; thence S 57°36'00" E, 887.60 feet to the East line of the West Half of said Southwest Quarter for a point of termination, EXCEPT a parcel of land in the Southwest Quarter of Section 17, Township 26 South, Range 1 West of the Sixth Principal Meridian, Sedgwick County, Kansas more

16-EMA-W 13812-SG015.05 Page 2 of 6

138.12 - Gordon Evans to Maize Westar RES #: 16-046

particularly described as beginning at a point 1280 feet north and 179.76 feet east of the Southwest corner of Section 17, Township 26 South, Range 1 West of the Sixth Principal Meridian, Sedgwick County, Kansas; thence east a distance of 593.24 feet; thence north a distance of 250 feet; thence northwest with a deflection of 57°16' to the left a distance of 231.8 feet; thence west with a deflection of 32°44' to the left a distance of 503 feet to the highway right of way; thence south along said highway right of way a distance of 265 feet; thence southeast with a deflection of 43°31' to the left a distance of 152.14 feet to the point of beginning, AND EXCEPT a tract of land in the West Half of the Southwest Quarter of Section 17, Township 26 South, Range 1 West of the Sixth Principal Meridian, Sedgwick County, Kansas more particularly described as commencing at a point on the West line, 1280.00 feet north of the Southwest corner of said Quarter Section, said West line having an assumed bearing of N 00°20'00" W; thence N89°40'00" E, 130.14 feet to a point on the Northerly right of way line of K-96 Highway, said point being the point of beginning; thence northerly along said right of way line on a curve of 4753.75 feet radius to the left, an arc distance of 12.78 feet, with a chord which bears N40°22'45" W, 12.78 feet; thence N 89°41'00" E, 48.00 feet along said right of way line; thence S 45°33'10" E, 13.87 feet to a point 1280.00 feet north and 179.76 feet east of the Southwest corner of said Ouarter Section: thence N 89°40'00" E, 593.24 feet; thence S 00°20'00" E, 400.00 feet; thence S 89°40'00" W, 341.98 feet to a point on said Northerly K-96 Highway right of way line; thence northerly along said right of way line, on a curve of 4753.75 feet (radius) to the left an arc distance of 500.76 feet, with a chord which bears N 37°17'03" W, 500.53 feet to the point of beginning.

The parties ratify the Permanent Easement and agree, acknowledge and consent to its modification and amendment pursuant to this Agreement, and Grantor otherwise grants, conveys and warrants unto Grantee, on the Grantor Real Property, as follows:

Grantor does hereby grant, convey and warrant unto Grantee the right and easement to alter, conduct surveys, construct, erect, inspect, install, maintain, operate, rebuild, reconstruct, relocate, remove, renew, repair and replace electric and communication transmission and distribution lines and their appurtenances under varying conditions of operation, including the poles, towers, anchors, guys, crossarms, insulators, conductors, conduit, ducts, cables, and other fixtures and equipment appurtenant thereto for the transmission and/or distribution of electric energy and communications in, along, under, across and over the Grantor Real Property on a strip of land particularly described in Exhibit "A" attached hereto and made part of this instrument by reference ("Right of Way") (individually and in any combination referred to as the "Rights"), together with the right of ingress to and egress from the Right of Way on the Grantor Real Property and contiguous land owned by Grantor for the purpose of Grantee exercising the Rights ("Access 16-EMA-W Page 3 of 6 138.12 - Gordon Evans to Maize 13812-SG015.05

The City of Maize, Kansas, a municipal corporation

Westar RES #: 16-046

Rights"). Grantee shall exercise the Rights and Access Rights in a reasonable and appropriate manner as determined in its good faith and when practicable, use existing roads and lanes.

In the exercise of the Rights and Access Rights, Grantee shall have the further right to erect and use gates in all fences that cross or obstruct the Access Rights or that shall hereafter cross or obstruct the Access Rights on the Grantor Real Property or contiguous land owned by Grantor, and also have the right to trim, remove, eradicate, cut and clear away any trees, limbs, brush and vines ("Woody Vegetation") on or adjoining the Right of Way or on routes exercised as Access Rights now or at any future time whenever in its judgment such Woody Vegetation will interfere with or endanger the exercise of the Rights or the Access Rights. All such Woody Vegetation shall be burned or removed by the Grantee unless otherwise agreed to by Grantor.

The Grantor, its heirs, successors, assigns and lessees, may cultivate, use and enjoy the Right of Way, provided such use shall not in the reasonable judgment of Grantee, interfere with or endanger the Rights, and provided further that no improvements, buildings or structures shall be located, constructed or otherwise placed on the Right of Way without the prior written consent of the Grantee, which consent shall not be unreasonably withheld.

In the event Grantee causes damage to Grantor or the Real Property from the exercise of the Rights or Access Rights, Grantee shall either cause the physical, material damage to be repaired or pay Grantor the reasonable cost of such work; said damages, if not mutually agreed upon, shall be appraised, ascertained and otherwise valued by three disinterested persons, one of whom shall be selected by each, Grantor and Grantee, their heirs or successors, assigns or lessees, and the third by the two so selected. The damages determined by such persons, or a majority of them, shall be conclusive. This shall be Grantee's only liability for damage.

This agreement shall be binding upon the heirs, successors and assigns of the Grantor and shall otherwise run with the land.

Grantor and Grantee, and their respective heirs, successors, assigns and lessees, agree and warrant that the property rights Grantee acquired on the Grantor Real Property from Grantor or its predecessors by virtue of the Permanent Easement shall hereafter be comprised of those rights specifically described in this Agreement as to the Grantor Real Property. Further, nothing contained within this Agreement shall serve to modify, amend, vacate or otherwise affect any term, condition, nature, extent or other characteristic of any easement or other right acquired through agreement or eminent domain action as to any person or location other than the Grantor, their heirs, successors and assigns, on the Grantor Real Property.

Page 4 of 6

This Agreement may be executed in count an original, but all of which, taken together, shall co	erparts, each of which shall be deemed to be onstitute one and the same agreement.
WITNESS the hand of the Grantor thisday or	f, 2016.
The City of Maize, Kansas, a municipal corporation	1
By:	By:
Name: Clair E. Donnelly	Name: Print Name Here
Title: Mayor	Title:

STATE OF		
COUNTY OF) SS:)	ACKNOWLEDGMENT
On this	day of	, 2016, before me, Public in and for said County and State aforesaid and
	r E. Donnelly, Mayor	
of The City of Maize, Kan	sas, a municipal corpo	<u>pration</u>
•	<u> </u>	delivered in the name and on behalf of said entity voluntary act and deed of said entity.
WITNESS my hand	d and seal the day and	year last above written.
	_	Notary Public
		Print Name Here
My appointment expires:		

EXHIBIT A

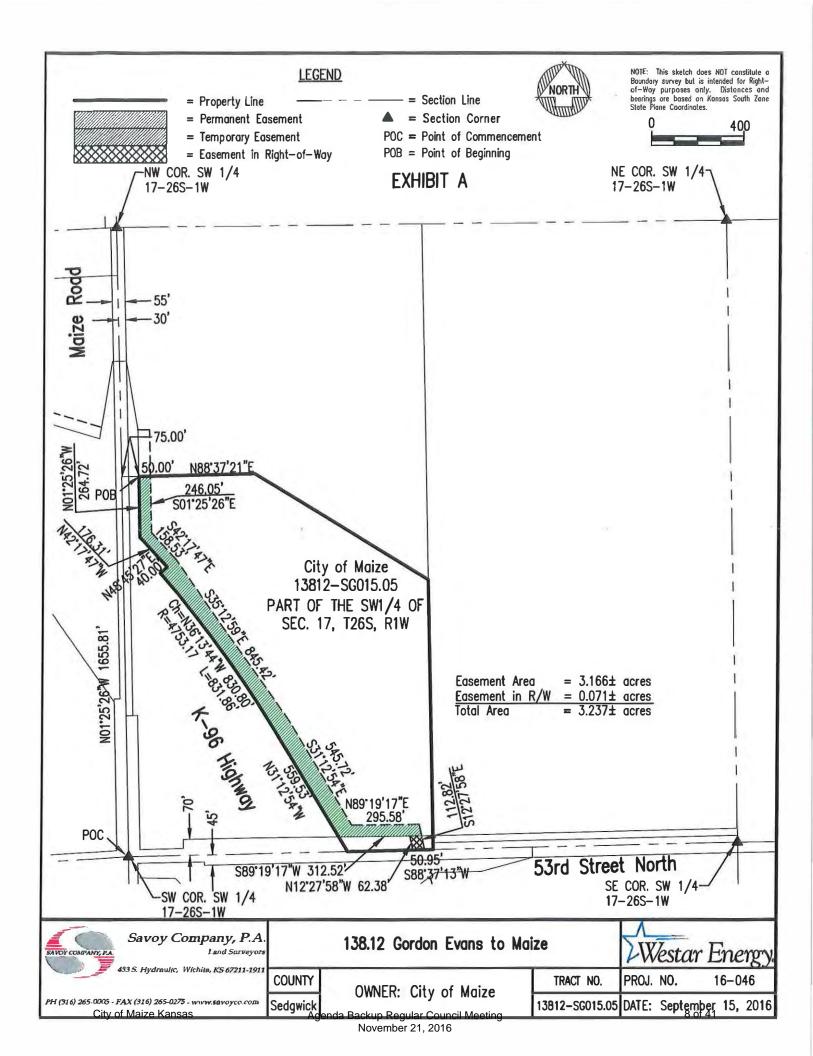
A KG&E Easement, being part of the Southwest Quarter of Section 17, Township 26 South, Range 1 West of the Sixth Principal Meridian, Sedgwick County, Kansas, described (with bearings and distances based on Kansas South State Plane Coordinates, NAD83) as Commencing at the Southwest corner thereof; thence NO1'25'26"W, on the west line of said Southwest Quarter, a distance of 1655.81 feet; thence N88°37'21"E, a distance of 75.00 feet to a point on the easterly right-of-way line of K-96 Highway and the Point of Beginning; thence continuing N88'37'21"E, a distance of 50.00 feet; thence S01'25'26"E, a distance of 246.05 feet; thence S42°17'47"E, a distance of 158.53 feet; thence S35°12'59"E, a distance of 845.42 feet; thence S31°12'54"E, a distance of 545.72 feet; thence N89'19'17"E, a distance of 295.58 feet; thence S12'27'58"E, a distance of 112.82 feet to a point on the south line of said Southwest Quarter; thence S88'37'13"W, on said south line, a distance of 50.95 feet; thence N12°27'58"W, a distance of 62.38 feet; thence S89°19'17"W, a distance of 312.52 feet to a point on the easterly right-of-way line of K-96 Highway, the remainder of the calls in this description being on said easterly line; thence N31°12'54"W, a distance of 559.53 feet to the Point of Curvature of a curve to the left, said curve having a radius of 4753.17 feet and a chord bearing and distance of N36°13'44"W, 830.80 feet; thence on said curve on orc length of 831.86 feet; thence N48°45'27"E, a distance of 40.00 feet; thence N42°17'47"W, a distance of 176.31 feet; thence NO1°25′26″W, a distance of 264.72 feet to the Point of Beginning.

Said parcel contains 140,984.2 square feet, or 3.237± acres.



Savoy Company, P.A. Land Surveyors	136.12 GOLDON EAGIS TO MICH	Westar Energy.		
433 S. Hydraulio, Wichita, KS 67211-1911	COUNTY OWNER: City of Maize	TRACT NO.	PROJ. NO.	16-046
PH (316) 265-0005 - FAX (316) 265-0275 - www.savayco.com City of Maize Kansas	Sedgwick Agenda Backup Regular Council Meeting	13812-SG015.05	DATE: Septemb	er 15, 2016

November 21, 2016



TEMPORARY CONSTRUCTION EASEMENT

For and in consideration of the sum of One Dollar (\$1.00) and other valuable consideration, the receipt of which is hereby acknowledged, <u>The City of Maize, Kansas,a municipal corporation</u>, hereinafter referred to as "Grantor," does hereby grant to **KANSAS GAS AND ELECTRIC COMPANY**, a Kansas corporation, a wholly owned subsidiary of Westar Energy, Inc., "Grantee," a temporary construction easement for the construction of <u>a Transmission Line known as Gordon Evans to Maize</u>, over the following described property located in Sedgwick County, Kansas, to wit:

Strips of land across a tract in the Southwest Quarter (SW/4) of Section 17, Township 26 South, Range 1 West. of the 6th P.M., Sedgwick County, Kansas, more particularly described on Exhibit "A," attached hereto and made a part hereof by reference;

			Construction						
thereafte	r.		0		, and	ı silali	cease	and ter	mmate
Transmis disinteres successor	on acc ssion L sted per rs, or a or a ma	ount of physicine; said damersons, one of assigns, and the ajority of themer	any physical deal injury to propages, if not me whom shall be third by the shall be concluding upon the	operty of Grautually agrees selected by two so selected usive as to the	ed upon, each, Greated. The facts.	the cons , shall be rantor ar e damag	truction e ascen nd Gran es dete	n of said tained by ntee, their ermined b	138kV y three r heirs,
			ornaing upon a						б.
The Circorpora	ty of M	laize, Kansas						_	
By:				. I	By: _				
Name:	Clair	E. Donnelly,	Mayor	N	Name: _				
Title:				T	Title:				

Pt. SW/4 S17-T26S-R1W The City of Maize, Kansas,a municipal corporation

STATE OF)
COUNTY OF) SS: ACKNOWLEDGMENT)
On thisday	of, 2016, before me,
	, a Notary Public in and for said County and State
aforesaid, personally appeared: Cl	air E. Donnelly, Mayor and
of The City of Maize, Kansas, a n	nunicipal corporation
	as signed and delivered in the name and on behalf of said entity e the free and voluntary act and deed of said entity.
WITNESS my hand and se	al the day and year last above written.
	Notary Public
	Print Name Here
My appointment expires:	

EXHIBIT A

A KG&E Temporary Easement, being port of the Southwest Quarter of Section 17, Township 26 South, Range 1 West of the Sixth Principal Meridian, Sedgwick County, Kansas, described (with bearings and distances based on Kansas South State Plane Coordinates, NAD83) as Commencing at the Southwest corner thereof; thence NO1"25'26"W, on the west line of said Southwest Quarter, a distance of 1655.81 feet; thence N88*37'21"E, a distance of 125.00 feet to the Point of Beginning; thence continuing N88'37'21"E, a distance of 205.00 feet; thence S01'25'26"E, a distance of 24.61 feet; thence S88'34'34"W, a distance of 205.00 feet; thence NO1'25'26"W, a distance of 24.77 feet to the Point of Beginning.

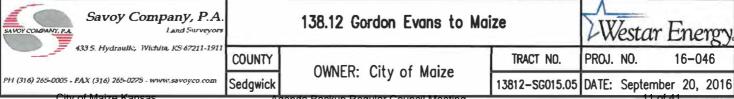
Said parcel contains 5061.0 square feet, or 0.116± acres.

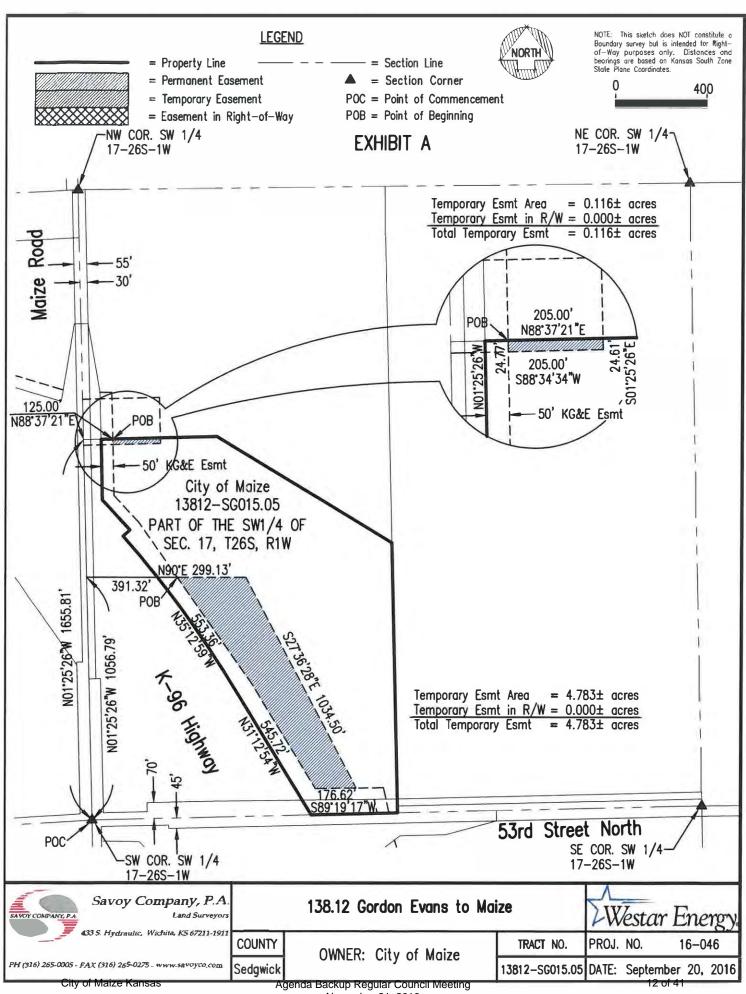
AND

A KG&E Temporary Easement, being part of the Southwest Quarter of Section 17, Township 26 South, Range 1 West of the Sixth Principal Meridian, Sedgwick County, Kansas, described (with bearings and distances based on Kansas South State Plane Coordinates, NAD83) as Commencing at the Southwest corner thereof; thence NO1'25'26"W, on the west line of said Southwest Quarter, a distance of 1056.79 feet; thence N90°00'00"E, a distance of 391.32 feet to the Point of Beginning; thence continuing N90°00'00"E, a distance of 299.13 feet; thence S27'36'28"E, a distance of 1034.50 feet; thence S89'19'17"W, a distance of 176.62 feet; thence N31°12'54"W, a distance of 545.72 feet; thence N35°12'59"W, a distance of 553.36 feet to the Point of Beginning.

Said parcel contains 208,337.9 square feet, or 4.783± acres.







November 21, 2016

Pt. NW/4 S20-T26S-R1W

EASEMENT MODIFICATION AGREEMENT

This agreement hereby modifies and amends the following easement(s) recorded in Sedgwick County, Kansas:

1. The easement dated <u>05-22-2006</u> recorded as DOC.#/FLM-PG: <u>28886313</u>; (each of which is incorporated herein and referred to individually and in any combination as the "Permanent Easement"), only with regard to Grantor Real Property (defined below) expressly identified in this Agreement to be modified. This agreement and its contents shall not in any way modify, amend, vacate or affect the Permanent Easement on other property.

For and in consideration of the mutual covenants contained herein and other good and valuable consideration, the receipt and sufficiency of which are hereby acknowledged, The City of Maize, Kansas, a municipal corporation, ("Grantor") and KANSAS GAS AND ELECTRIC COMPANY, a Kansas corporation, a wholly owned subsidiary of Westar Energy, Inc., its successors, assigns and lessees, ("Grantee") do hereby modify and amend the terms and conditions of the Permanent Easement in, along, under, across, and over only the real property owned by Grantor upon which is located the Right of Way (defined below), such real property referred to as "Grantor Real Property" and described as:

Beginning at a point in the North line of the Northwest Quarter of Section 20, Township 26 South, Range 1 West of the Sixth Principal Meridian, Sedgwick County, Kansas, and 1476.8 feet west of the Northeast corner of the Northwest Quarter of Section 20; thence south at right angles, a distance of 87 feet; thence southeasterly at an included angle of 158°22', a distance of 600 feet; thence southeasterly at an included angle of 167°07', a distance of 376.54 feet; thence west parallel with the North line of said Section 20, a distance of 719.65 feet; thence North 955 feet to a point in the North

16-EMA-W 13812-SG015.09 The City of Maize, Kansas, a municipal corporation 138.12 - Gordon Evans to Maize Westar RES #: 16-046

Page 1 of 4

line of said Section 20; thence east 285.08 feet to the point of beginning, EXCEPT that portion taken in Condemnation C-8172 for HWY K-96.

The parties ratify the Permanent Easement and agree, acknowledge and consent to its modification and amendment pursuant to this Agreement, and Grantor otherwise grants, conveys and warrants unto Grantee, on the Grantor Real Property, as follows:

Grantor does hereby grant, convey and warrant unto Grantee the right and easement to alter, conduct surveys, construct, erect, inspect, install, maintain, operate, rebuild, reconstruct, relocate, remove, renew, repair and replace electric and communication transmission and distribution lines and their appurtenances under varying conditions of operation, including the poles, towers, anchors, guys, crossarms, insulators, conductors, conduit, ducts, cables, and other fixtures and equipment appurtenant thereto for the transmission and/or distribution of electric energy and communications in, along, under, across and over the Grantor Real Property on a strip of land particularly described in Exhibit "A" attached hereto and made part of this instrument by reference ("Right of Way") (individually and in any combination referred to as the "Rights"), together with the right of ingress to and egress from the Right of Way on the Grantor Real Property and contiguous land owned by Grantor for the purpose of Grantee exercising the Rights ("Access Rights"). Grantee shall exercise the Rights and Access Rights in a reasonable and appropriate manner as determined in its good faith and when practicable, use existing roads and lanes.

In the exercise of the Rights and Access Rights, Grantee shall have the further right to erect and use gates in all fences that cross or obstruct the Access Rights or that shall hereafter cross or obstruct the Access Rights on the Grantor Real Property or contiguous land owned by Grantor, and also have the right to trim, remove, eradicate, cut and clear away any trees, limbs, brush and vines ("Woody Vegetation") on or adjoining the Right of Way or on routes exercised as Access Rights now or at any future time whenever in its judgment such Woody Vegetation will interfere with or endanger the exercise of the Rights or the Access Rights. All such Woody Vegetation shall be burned or removed by the Grantee unless otherwise agreed to by Grantor.

The Grantor, its heirs, successors, assigns and lessees, may cultivate, use and enjoy the Right of Way, provided such use shall not in the reasonable judgment of Grantee, interfere with or endanger the Rights, and provided further that no improvements, buildings or structures shall be located, constructed or otherwise placed on the Right of Way without the prior written consent of the Grantee, which consent shall not be unreasonably withheld.

In the event Grantee causes damage to Grantor or the Real Property from the exercise of the Rights or Access Rights, Grantee shall either cause the physical, material damage to be repaired or pay Grantor the reasonable cost of such work; said damages, if not mutually agreed upon, shall be appraised, ascertained and otherwise valued by three disinterested persons, one of whom shall be selected by each, Grantor and Grantee, their heirs or successors, assigns or lessees, and the third by the two so selected. The damages determined by such persons, or a majority of them, shall be conclusive. This shall be Grantee's only liability for damage.

16-EMA-W 13812-SG015.09 The City of Maize, Kansas, a municipal corporation

City of Maize Kansas

138.12 - Gordon Evans to Maize Westar RES #: 16-046

Page 2 of 4

This agreement shall be binding upon the heirs, successors and assigns of the Grantor and shall otherwise run with the land.

Grantor and Grantee, and their respective heirs, successors, assigns and lessees, agree and warrant that the property rights Grantee acquired on the Grantor Real Property from Grantor or its predecessors by virtue of the Permanent Easement shall hereafter be comprised of those rights specifically described in this Agreement as to the Grantor Real Property. Further, nothing contained within this Agreement shall serve to modify, amend, vacate or otherwise affect any term, condition, nature, extent or other characteristic of any easement or other right acquired through agreement or eminent domain action as to any person or location other than the Grantor, their heirs, successors and assigns, on the Grantor Real Property.

This Agreement may be executed an original, but all of which, taken together			
WITNESS the hand of the Grantor this	day of	, 2016.	
The City of Maize, Kansas, a municipal co	orporation		
Ву:	By:		
Name: Clair E. Donnelly	Name:	Print Name Here	
Title: Mayor	Title:		

Page 3 of 4

STATE OF)	
COUNTY OF) SS:	ACKNOWLEDGMENT
On this	day of	, 2016, before me, ary Public in and for said County and State aforesaid
		yor and
of The City of Maize,	Kansas, a municipal co	orporation .
_	_	and delivered in the name and on behalf of said entity and voluntary act and deed of said entity.
WITNESS my	hand and seal the day	and year last above written.
		Notary Public
		Print Name Here
My appointment expir	es:	

EXHIBIT A

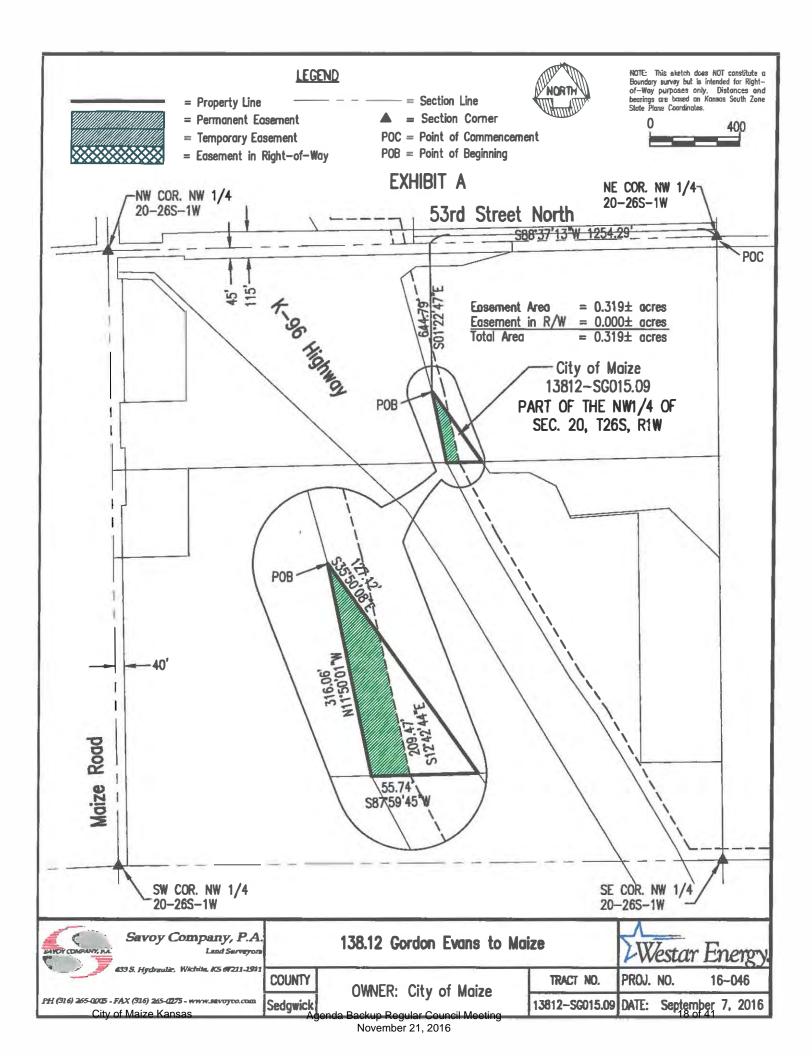
A 50 foot wide KG&E Easement, being part of the Northwest Quarter of Section 20, Township 26 South, Range 1 West of the Sixth Principal Meridian, Sedgwick County, Kansas, described (with bearings and distances based on Kansas South State Plane Coordinates, NAD83) as Commencing at the Northeast corner thereof; thence S88'37'13"W, on the north line of said Northwest Quarter, a distance of 1254.29 feet; thence S01'22'47"E, a distance of 644.79 feet to a point on the easterly right-of-way line of K-96 Highway and the Point of Begnning; thence S35'50'08"E, a distance of 127.12 feet; thence S12'42'44"E, a distance of 209.47 feet; thence S87'59'45"W, a distance of 55.74 feet to a point on the easterly right-of-way line of K-96 Highway; thence N11'50'01"W, on said easterly line, a distance of 316.06 feet to the Point of Beginning.

Said parcel contains 13,908.1 square feet, or $0.319\pm$ acres.



Savoy Company, P.A.	130.12 GOLGOLI EVOLIS TO MUI	Westar Energy		
430 S. Hydraulic, Wichita, KS 67211-1911	COUNTY OWNER: City of Maize	TRACT NO.	PROJ. NO.	16-046
PH (316) 265-0005 - FAX (316) 265-0275 - www.savoyco.com City of Maize Kansas	Sedgwick Sedgwick Agenda Backup Regular Council Meeting	13812-SG015.09	DATE: Septem	er 7, 2016

November 21, 2016



GROSS

1,260.00

1,260.00

160.00

160.00

260.00

260.00

26.25

26.25

150.00

190.00

100.00

100.00

540.00

P.O. #

1099: N

20 5-00-7500

01 5-40-7502

01 5-10-6301

01 5-20-8007

02 5-00-8602

02 5-00-8602

02 5-00-8602

02 5-00-8602

DISCOUNT G/L ACCOUNT

10/06/2016 9:06 AM

PACKET: 00849 10616 AP
VENDOR SET: 0 ITY OF MAIZE AP

SEQUENCE : ALFRABETIC

-----TD-----

I-1167

I-0461

01-0037

01-0610

01-0402

I-1010042

I-201610054656

I-201610054657

I-910801

I-910802

I-201610054659

DUE TO/FROM ACCOUNTS SUPPRESSED

ITM DATE

10/02/2016 SLUDGE REMOVAL

AGRI ENVIRONMENTAL SERVICES, L

ANDREW'S CLEANING SERVICE

ASCE MEMBERSHIP

BAYSINGERS STORE

BMP EROSION SOLUTIONS

AΡ

AΡ

BANK CODE -----DESCRIPTION-----

=== VENDOR TOTALS ===

=== VENDOR TOTALS ===

MEMBERSHIP DUES-MCKINLEY

=== VENDOR TOTALS ===

=== VENDOR TOTALS ===

9/26/2016 BMP MATERIALS 3912 LILY CIRCL

9/26/2016 BMP MATERIALS-709 HORSESHOE

9/26/2016 BMP MATERIALS-4418 CASSIE

9/26/2016 BMP MATERIALS-11326 WILKINSON

=== VENDOR TOTALS ===

BMP MATERIALS

BMP MATERIALS

9/25/2016 COMMUNITY BUILDING CLEANING

9/06/2016 MEMBERSHIP DUES-MCKINLEY

UNIFORMS-PHELPS

10/03/2016 UNIFORMS-PHELPS

SLUDGE REMOVAL

DUE: 10/02/2016 DISC: 10/02/2016

DUE: 9/25/2016 DISC: 9/25/2016

DUE: 9/06/2016 DISC: 9/06/2016

DUE: 10/03/2016 DISC: 10/03/2016

DUE: 9/26/2016 DISC: 9/26/2016

DUE: 9/26/2016 DISC: 9/26/2016

DUE: 9/26/2016 DISC: 9/26/2016

DUE: 9/26/2016 DISC: 9/26/2016

BMP MATERIALS-709 HORSESHOE

BMP MATERIALS 3912 LILY CIRCLE

COMMUNITY BUILDING CLEANING

PAGE: 1

CONTRACTORS

PROFESSIONAL SE

ORGANIZATION ME

GROUNDS SUPPLIE

GROUNDS SUPPLIE

GROUNDS SUPPLIE

GROUNDS SUPPLIE

UNIFORMS

--ACCOUNT NAME-- DISTRIBUTION

1,260.00

160.00

260.00

26.25

150.00

190.00

100.00

100.00

Agenda Backup Regular Council Meeting
November 21, 2016

PACKET: 00849 10616 AP

VENDOR SET: 01 ITY OF MAIZE AP

SEQUENCE : ALFMABETIC

DUE TO/FROM ACCOUNTS SUPPRESSED

ID		DESCRIPTION	GROSS DISCOUNT	P.O. # G/L ACCOUNT	ACCOUNT NAME I		
	WER SYSTEMS	=======================================				#=======	
I-1061748	9/07/2016 AP	GENERATOR SERVICE DUE: 9/07/2016 DISC: 9/07/2016 GENERATOR SERVICE	1,166.61	1099: N 20 5-00-8109	ELECTRICAL EQUI	1,166.61	
		=== VENDOR TOTALS ===	1,166.61				
	ND COMPANY,	INC.			=======================================	=======================================	tom
I-53579	9/22/2016 AP	CRUSHED ROCKS-ROADS/CEMETERY DUE: 9/22/2016 DISC: 9/22/2016 CRUSHED ROCKS-ROADS/CEMETERY CRUSHED ROCKS-ROADS/CEMETERY	3,277.92 >	1099: N 98 5-00-8310 02 5-00-8204	OTHER SUPPLIES SAND/GRAVEL/STO	51.96 3,225.96	Carretery
		=== VENDOR TOTALS ===	3,277.92		Openas jour		
	ST AID & SAF						
I-5006133917	9/26/2016 AP	FIRST AID KIT REFILL-SHOP DUE: 9/26/2016 DISC: 9/26/2016 FIRST AID KIT REFILL-SHOP	29.50	1099: N 02 5-00-8503	SAFETY EQUIPMEN	29.50	
		=== VENDOR TOTALS ===	29.50				
01-0080 CS & S GRA				======================================		=======================================	:
I-158765	9/30/2016 AP	PD SUPPLIES DUE: 9/30/2016 DISC: 9/30/2016 PD SUPPLIES	257.42	1099: N 01 5-20-8603	COMMODITIES	257.42	-
		=== VENDOR TOTALS ===	257.42				
01-0085 DAVE BOWMA							=
I-201610054649	9/30/2016 AP	PRE EMPLOYMENT SCREENING DUE: 9/30/2016 DISC: 9/30/2016 PRE EMPLOYMENT SCREENING	175.00	1099: N 01 5-20-7010	PRE-EMPLOYMENT	175.00	-
		=== VENDOR TOTALS ===	175.00				
	FICE SYSTEMS	;	==========	=======================================	=======================================	-========	=
I-386435	9/26/2016 AP	MAINTENACE-COPIERS/PRINTERS DUE: 9/26/2016 DISC: 9/26/2016 MAINTENACE-COPIERS/PRINTERS	87.50	1099: N 01 5-10-7601	EQUPMENT RENTAL	87.50	-
		=== VENDOR TOTALS ===	87.50				

10/06/2016 9:06 AM

PACKET: 00849 10616 AP

VENDOR SET: 0. ITY OF MAIZE AP

SEQUENCE : ALPHABETIC

DUE TO/FROM ACCOUNTS SUPPRESSED

ID		DESCRIPTION	GROSS DISCOUNT	P.O. # G/L ACCOUNT	ACCOUNT NAME	
	HARTENSTEIN	======================================	=========			
I-20161005464	9/26/2016 AP	PUBLIC DEFENDER -CASE #16-237 DUE: 9/26/2016 DISC: 9/26/2016 PUBLIC DEFENDER -CASE #16-237	150.00	1099: N 12 5-00-7908	PUBLIC DEFENDER	150.00
		=== VENDOR TOTALS ===	150.00			
	CONSTRUCTION, IN	======================================	=========			=========
I-2672	9/26/2016 AP	MATERIALS BINS-PW DUE: 9/26/2016 DISC: 9/26/2016 MATERIALS BINS-PW	13,145.00	1099: N 04 5-00-9923	OTHER CAPITAL C	13,145.00
		=== VENDOR TOTALS ===	13,145.00	CIP		
	L & PAMELA J KRIK		========			
I-20161005465	0 10/05/2016 AP	LEASE PURCHASE AGREEMENT DUE: 10/05/2016 DISC: 10/05/2016 LEASE PURCHASE AGREEMENT	1,565.73	1099: N 20 5-00-8975	UTILITY EASEMEN	1,565.73
		=== VENDOR TOTALS ===	1,565.73	•		
	ER WICHITA YMCA	=======================================	=======================================	=======================================		
I-8954	9/21/2016 AP	MEMBERSHIPS-091516-121516 DUE: 9/21/2016 DISC: 9/21/2016 MEMBERSHIPS-091516-121516	712.50	1099: N 01 5-10-6301	ORGANIZATION ME	712.50
		=== VENDOR TOTALS ===	712.50			
01-0118 H.M.S		**********************			:======================================	============
I-2032	9/28/2016 AP	CUSTODIAL SUPPLIES DUE: 9/28/2016 DISC: 9/28/2016 CUSTODIAL SUPPLIES	230.40	1099: N 02 5-00-8601	CUSTODIAL SUPPL	230.40
		=== VENDOR TOTALS ===	230.40			
	L OIL DISTRIBUTOR	s, inc.				=========
I-90822886	9/23/2016 AP	DIESEL FUEL DUE: 9/23/2016 DISC: 9/23/2016 DIESEL FUEL FOR PUBLIC WORKS	2,073.90	1099: N 02 5-00-8305	DIESEL FUEL DIESEL FUEL	691.30

10/06/2016 9:06 AM PACKET: 00849 70616 AP

VENDOR SET: 0. ITY OF MAIZE AP

SEQUENCE : ALPHABETIC

DUE TO/FROM ACCOUNTS SUPPRESSED

PAGE: 4

TTM DATE GROSS P.O. # BANK CODE ------DESCRIPTION-----DISCOUNT G/L ACCOUNT --ACCOUNT NAME-- DISTRIBUTION 01-0340 HANNA VESTERING 8/22/2016 MILEAGE-081016 THRU 082216 I-201610054662 29.16 ΑP DUE: 8/22/2016 DISC: 8/22/2016 1099: N MILEAGE-081016 THRU 082216 01 5-10-6305 MILEAGE/TRAVEL 29.16 I-201610054663 8/31/2016 MILEAGE-082216 THRU 083116 28.62 DUE: 8/31/2016 DISC: 8/31/2016 AΡ 1099: N MILEAGE-082216 THRU 083116 01 5-10-6305 MILEAGE/TRAVEL 28.62 I-201610054664 9/13/2016 MILEAGE-090116 THRU 091316 36.72 DUE: 9/13/2016 DISC: 9/13/2016 1099: N MILEAGE-090116 THRU 091316 01 5-10-6305 MILEAGE/TRAVEL 36.72 9/20/2016 MILEAGE-091416 THRU 092016 27.00 I-201610054665 DUE: 9/20/2016 DISC: 9/20/2016 1099: N MILEAGE-091416 THRU 092016 01 5-10-6305 MILEAGE/TRAVEL 27.00 === VENDOR TOTALS === 121.50 _______ 01-0120 ICE MASTERS 9/25/2016 ICE MACHINE RENTAL I-4100159 80.00 DUE: 9/25/2016 DISC: 9/25/2016 1099: N ICE MACHINE RENTAL 01 5-40-8603 COMMODITIES 80.00 === VENDOR TOTALS === 80.00 _______ 01-0143 KANSAS DEPT OF REVENUE I-201610054651 10/01/2016 3RD OUARTER WATER FEES 1,615.11 DUE: 10/01/2016 DISC: 10/01/2016 1099: N 3RD QUARTER WATER FEES 21 5-00-9200 WATER TAX EXPEN 1,615.11 === VENDOR TOTALS === 1,615.11 01-0151 KANSAS ONE-CALL SYSTEM, INC. I-6090356 9/30/2016 SEPTEMBER LOCATES 192.00 DUE: 9/30/2016 DISC: 9/30/2016 1099: N SEPTEMBER LOCATES 20 5-00-7502 PROFESSIONAL SE 96.00 SEPTEMBER LOCATES 21 5-00-7502 96.00 PROFESSIONAL SE

=== VENDOR TOTALS ===

192.00

10/06/2016 9:06 AM

PACKET: 00849 7616 AP

SEQUENCE : ALPHABETIC

DUE TO/FROM ACCOUNTS SUPPRESSED

ID		DESCRIPTION	GROSS DISCOUNT	P.O. # G/L ACCOUNT	ACCOUNT NAME	
	TE TREASURER					
I-201610054653	9/28/2016 AP	2016A GO BONDS DUE: 9/28/2016 DISC: 9/28/2016 2016A GO BONDS	5,330.00	1099: N 76 5-00-7502	PROFESSIONAL SE	5,330.00
		=== VENDOR TOTALS ===	5,330.00	/		
01-0165 KWIK SHOP,						:========
I-201610054666	9/15/2016 AP	UNLEADED FUEL DUE: 9/15/2016 DISC: 9/15/2016 UNLEADED FUEL	1,481.59	1099: N 01 5-20-8306	UNLEADED FUEL	1,481.59
		=== VENDOR TOTALS ===	1,481.59			
	KANSAS MUNCI	PALITIES	========			
I-16-2769	9/26/2016 AP	REGIONAL SUPPER-CLASEN DUE: 9/26/2016 DISC: 9/26/2016 REGIONAL SUPPER-CLASEN	25.00	1099: N 01 5-01-6302	CONFERENCES/WOR	25.00
I-16-2770	9/26/2016 AP	REGIONAL SUPPER-DONNELLY DUE: 9/26/2016 DISC: 9/26/2016 REGIONAL SUPPER-DONNELLY	25.00	1099: N 01 5-01-6302	CONFERENCES/WOR	25.00
I-16-2771	9/26/2016 AP	REGIONAL SUPPER-FITZMIER DUE: 9/26/2016 DISC: 9/26/2016 REGIONAL SUPPER-FITZMIER	25.00	1099: N 01 5-01-6302	CONFERENCES/WOR	25.00
		=== VENDOR TOTALS ===	75.00			
01-0494 M & M LAWN						
I-0353-36	10/01/2016 AP	CEMETERY MOWING DUE: 10/01/2016 DISC: 10/01/2016 CEMETERY MOWING	1,340.00	1099: N 98 5-00-7520	CEMETERY GROUND	1,340.00
		=== VENDOR TOTALS ===	1,340.00			
01-0183 MAUGHAN LA				=======================================	=======================================	
I-201610054652	10/01/2016 AP	CITY PROSECUTOR-SEPTEMBER DUE: 10/01/2016 DISC: 10/01/2016 CITY PROSECUTOR-SEPTEMBER	1,200.00	1099: N 01 5-30-7502	PROFESSIONAL SE	1,200.00
		=== VENDOR TOTALS ===	1,200.00			

10/06/2016 9:06 AM A/P I

PACKET: 00849 100616 AP

VENDOR SET: 01 ITY OF MAIZE AP

SEQUENCE : AL. BETIC

DUE TO/FROM ACCOUNTS SUPPRESSED

P.O. # GROSS ITM DATE DISCOUNT G/L ACCOUNT BANK CODE -----DESCRIPTION-------ACCOUNT NAME-- DISTRIBUTION 01-0416 9/21/2016 CEMETERY DRAINAGE SUPPLIES I-96791 181.76 DUE: 9/21/2016 DISC: 9/21/2016 1099: N CEMETERY DRAINAGE SUPPLIES 98 5-00-8310 OTHER SUPPLIES 181.76 === VENDOR TOTALS === 181.76 ______ MISCELLANEOUS VENDOR I-201610054655 9/26/2016 PAGET COOKS: BOND REFUND 50.00 DUE: 9/26/2016 DISC: 9/26/2016 1099: N PAGET COOKS: BOND REFUND 01 5-30-9908 50.00 MUNICIPAL BOND === VENDOR TOTALS === 50.00 O'REILLY AUTOMOTIVE, INC. 9/17/2016 PD CAR SUPPLIES I-4598-235772 19.78 DUE: 9/17/2016 DISC: 9/17/2016 1099: N PD CAR SUPPLIES 01 5-20-8104 AUTOMOTIVE 19.78 9/27/2016 PARTS FOR 1967 FORD TRACTOR I-4598-241112 4.99 DUE: 9/27/2016 DISC: 9/27/2016 1099: N PARTS FOR 1967 FORD TRACTOR 02 5-00-8106 LAWN CARE EOUIP 4.99 === VENDOR TOTALS === 24.77 ______ 01-0197 OFFICE OF THE ATTORNEY GENERAL I-LG-16-001670 9/30/2016 2016A GO BONDS 390.00 DUE: 9/30/2016 DISC: 9/30/2016 1099: N 2016A GO BONDS 76 5-00-7502 390.00 PROFESSIONAL SE 390.00 === VENDOR TOTALS === 01-0312 OMEGA RAIL MANAGEMENT 9/27/2016 LEASE AGREEMENT #550748 I-16-550748 303.97 DUE: 9/27/2016 DISC: 9/27/2016 1099: N LEASE AGREEMENT #550748 20 5-00-7502 PROFESSIONAL SE 303.97 9/27/2016 LEASE AGREEMENT #550749 I-16-550749 303.97 DUE: 9/27/2016 DISC: 9/27/2016 1099: N LEASE AGREEMENT #550749 20 5-00-7502 303.97 PROFESSIONAL SE I-16-550750 9/27/2016 LEASE AGREEMENT #550750 303.97 DUE: 9/27/2016 DISC: 9/27/2016 ΑP 1099: N LEASE AGREEMENT #550750 20 5-00-7502 PROFESSIONAL SE 303.97

PACKET: 00849 100616 AP

VENDOR SET: 07 ITY OF MAIZE AP

SEQUENCE : AL BETIC

DUE TO/FROM ACCOUNTS SUPPRESSED

PAGE: 7 A/P Direct Item Register

	-ID		DESCRIPTION	GROSS DISCOUNT	P.O. # G/L ACCOUNT	ACCOUNT NAME	
01-0312	OMEGA RAIL M		(** CONTINUED **)				
I-16-55	50751	9/27/2016 AP	LEASE AGREEMENT #550751 DUE: 9/27/2016 DISC: 9/27/2016 LEASE AGREEMENT #550751	303.97	1099: N 20 5-00-7502	PROFESSIONAL SE	303.97
			=== VENDOR TOTALS ===	1,215.88			
01-0208	PFAFF SIGNS						
I-5972		9/14/2016 AP	STREET SIGNAGE DUE: 9/14/2016 DISC: 9/14/2016 STREET SIGNAGE	50.50	1099: N 02 5-00-8702	PERMANENT SIGNS	50.50
			=== VENDOR TOTALS ===	50.50			
01-0210	POSTAGE BY P		=======================================		=======================================		=======================================
I-20163	10054660	9/18/2016 AP	POSTAGE DUE: 9/18/2016 DISC: 9/18/2016 POSTAGE POSTAGE POSTAGE POSTAGE POSTAGE POSTAGE POSTAGE	503.50	1099: N 01 5-10-7203 01 5-20-7203 01 5-30-7203 20 5-00-7203 21 5-00-7203	POSTAGE POSTAGE POSTAGE POSTAGE POSTAGE	100.70 100.70 100.70 100.70 100.70
			=== VENDOR TOTALS ===	503.50			
01-0213	PRIDE AG RES						
I-2016:	10054647	9/25/2016 AP	SUPPLIES DUE: 9/25/2016 DISC: 9/25/2016 SUPPLIES	888.17	1099: N 01 5-40-8109 01 5-40-8601 02 5-00-8104 02 5-00-8110 02 5-00-8310 02 5-00-8310 02 5-00-8310 02 5-00-8302 02 5-00-8005 20 5-00-8005 20 5-00-8603 20 5-00-8603 20 5-00-8508 98 5-00-8310	ELECTRICAL EQUI CUSTODIAL SUPPL AUTOMOTIVE LAWN CARE EQUIP EQUIPMENT PARTS BATTERIES (NON OTHER SUPPLIES HAND TOOLS OFFICE SUPPLIES OTHER SUPPLIES EQUIPMENT COMMODITIES COMMODITIES HAND TOOLS OTHER SUPPLIES	115.95 22.83 5.99 39.18 116.68 19.98 89.10 34.99 7.98 100.83 80.36 59.98 50.87 141.46 1.99

10/06/2016 9:06 AM

PACKET: 00849 100616 AP

VENDOR SET: 0 ITY OF MAIZE AP

SEQUENCE : AL ABETIC

DUE TO/FROM ACCOUNTS SUPPRESSED

ID		DESCRIPTION	GROSS DISCOUNT	P.O. # G/L ACCOUNT	ACCOUNT NAME	
01-0224 ROBERT'S F					=======================================	=======================================
I-389923	9/21/2016 AP	OFFICE SUPPLIES DUE: 9/21/2016 DISC: 9/21/2016 OFFICE SUPPLIES	10.74	1099: N 01 5-10-8005	OFFICE SUPPLIES	10.74
I-390112	9/22/2016 AP	OFFICE SUPPLIES DUE: 9/22/2016 DISC: 9/22/2016 OFFICE SUPPLIES	39.74	1099: N 01 5-10-8005	OFFICE SUPPLIES	39.74
I-390450	9/27/2016 AP	OFFICE SUPPLIES DUE: 9/27/2016 DISC: 9/27/2016 OFFICE SUPPLIES	19.93	1099: N 01 5-10-8005	OFFICE SUPPLIES	19.93
		=== VENDOR TOTALS ===	70.41			
01-0231 SARA JAVIE				=======================================		
I-201610054658	9/30/2016 AP	MILEAGE-090816 THRU 093016 DUE: 9/30/2016 DISC: 9/30/2016 MILEAGE-090816 THRU 093016	166.32	1099: N 01 5-30-6301	ORGANIZATION ME	166.32
		=== VENDOR TOTALS ===	166.32			
	BANK OF KANSA	S CITY	========	=======================================	=======================================	
I-201610064667	9/19/2016 AP	MPBC REF BONDS SERIES 2016A DUE: 9/19/2016 DISC: 9/19/2016 MPBC REF BONDS SERIES 2016A	23,143.33	1099: N 01 5-80-9904	INTEREST ON BON	23,143.33
		=== VENDOR TOTALS ===	23,143.33			
	COUNTY DIVISI	ON OF FI				
I-1800042621	10/04/2016 AP	JAIL HOUSING FEES-SEPTEMBER DUE: 10/04/2016 DISC: 10/04/2016 JAIL HOUSING FEES-SEPTEMBER	810.54	1099: N 01 5-30-9909	COUNTY JAIL HOU	810.54
		=== VENDOR TOTALS ===	810.54			
01-0716 SHERWIN W	======== ILLIAMS COMPA	======================================				
I-3426-3	9/21/2016 AP	STREET PAINT DUE: 9/21/2016 DISC: 9/21/2016 STREET PAINT	79.40	1099: N 02 5-00-8603	COMMODITIES	79.40
I-3780-3	9/30/2016 AP	STREET PAINT DUE: 9/30/2016 DISC: 9/30/2016 STREET PAINT	81.90	1099: N 02 5-00-8603	COMMODITIES	81.90

10/06/2016 9:06 AM PACKET: 00849 100616 AP

VENDOR SET: 0 'ITY OF MAIZE AP

SEQUENCE : AL ABETIC

DUE TO/FROM ACCOUNTS SUPPRESSED

DUE TO/FROM ACCOUNTS SUPPRESSED

GROSS P.O. # ITM DATE DISCOUNT G/L ACCOUNT ----ID-----BANK CODE ------DESCRIPTION-------ACCOUNT NAME-- DISTRIBUTION (** CONTINUED **) SHERWIN WILLIAMS COMPANY 01-0716 I-7333-5 9/28/2016 STREET PAINT 81.90 DUE: 9/28/2016 DISC: 9/28/2016 1099: N STREET PAINT 02 5-00-8603 COMMODITIES 81.90 === VENDOR TOTALS === 243.20 01-0252 THE CLARTON 9/30/2016 FALL SPORTS AD-MAIZE HIGH I-61828 100.00 DUE: 9/30/2016 DISC: 9/30/2016 1099: N FALL SPORTS AD-MAIZE HIGH 01 5-80-7970 COMMUNITY SERVI 100.00 9/23/2016 ORDINANCE #923 PUBLICATION 182.00 I-61967 DUE: 9/23/2016 DISC: 9/23/2016 1099: N ORDINANCE #923 PUBLICATION 01 5-10-7205 LEGAL PUBLICATI 182.00 === VENDOR TOTALS === 282.00 _______ 01-0255 TKE CORP. 10/01/2016 ELEVATOR MAINTENANCE-4TH OTR I-3002819774 210.91 DUE: 10/01/2016 DISC: 10/01/2016 1099: N ELEVATOR MAINTENANCE-4TH OTR 01 5-40-7502 PROFESSIONAL SE 210.91 === VENDOR TOTALS === 210.91 01-0256 TKFAST I-23197 9/25/2016 OFF SITE BACKUP 450.00 DUE: 9/25/2016 DISC: 9/25/2016 1099: N OFF SITE BACKUP 01 5-10-7504 COMPUTER TECH S 450.00 === VENDOR TOTALS === 450.00 01-0262 TRUCK PARTS & EQUIPMENT, INC. 9/23/2016 SKID STEER LIGHT I-1299457 9.12 AΡ DUE: 9/23/2016 DISC: 9/23/2016 1099: N SKID STEER LIGHT 02 5-00-8109 ELECTRICAL EOUI 9.12 === VENDOR TOTALS === 9.12

10/06/2016 9:06 AM

PACKET: 00849 100616 AP

VENDOR SET: 0: ITY OF MAIZE AP

SEQUENCE : AL:..ABETIC

DUE TO/FROM ACCOUNTS SUPPRESSED

	ITM DATE	DDG 92-2-2-2-	GROSS	P.O. #	AGGOVER MANE	D.T.GERD.T.D.I.EET.C.I.
ID ===========================		DESCRIPTION	DISCOUNT	G/L ACCOUNT	ACCOUNT NAME	
01-0264 TYLER TEC	HNOLOGIES					
I-025-168466	10/01/2016	MONTHLY ONLINE HOSTING	190.00			
	AP	DUE: 10/01/2016 DISC: 10/01/2016		1099: N		
		MONTHLY ONLINE HOSTING		01 5-30-7504	COMPUTER TECH S	116.67
		MONTHLY ONLINE HOSTING		20 5-00-7504	COMPUTER TECH S	36.67
		MONTHLY ONLINE HOSTING		21 5-00-7504	COMPUTER TECH S	36.66
		=== VENDOR TOTALS ===	190.00			
01-0266 UNI FIRST						
I-2400658105		UNIFORMS AND MATS	446.64			
	AP	DUE: 9/27/2016 DISC: 9/27/2016		1099: N		
		UNIFORMS AND MATS		01 5-40-7804	UNIFORMS/MATS C	111.66
		UNIFORMS AND MATS		02 5-00-7804	UNIFORMS/MATS C	111.66
		UNIFORMS AND MATS		20 5-00-7804	UNIFORMS/MATS C	111.66
		UNIFORMS AND MATS		21 5-00-7804	UNIFORMS/MATS C	111.66
I-2400659569	10/04/2016	UNIFORMS AND MATS	168.59			
	AP	DUE: 10/04/2016 DISC: 10/04/2016		1099: N		
		UNIFORMS AND MATS		01 5-40-7804	UNIFORMS/MATS C	42.15
		UNIFORMS AND MATS		02 5-00-7804	UNIFORMS/MATS C	42.15
		UNIFORMS AND MATS		20 5-00-7804	UNIFORMS/MATS C	42.15
		UNIFORMS AND MATS		21 5-00-7804	UNIFORMS/MATS C	42.14
		=== VENDOR TOTALS ===	615.23			
01-0270 USA BLUE						
I-066201	9/21/2016	WWTP EQUIPMENT	366.68			
	AP	DUE: 9/21/2016 DISC: 9/21/2016		1099: N		
		WWTP EQUIPMENT		20 5-00-8402	EQUIPMENT	366.68
		=== VENDOR TOTALS ===	366.68			
	CARD SOLUTIO	 ns				
I-201610054661	9/14/2016	POSTAGE/SUPPLIES	444.94			
	AP	DUE: 9/14/2016 DISC: 9/14/2016		1099: N		
		POSTAGE/SUPPLIES		20 5-00-8603	COMMODITIES	99.50
		POSTAGE/SUPPLIES		02 5-00-8402	EQUIPMENT	322.49
		POSTAGE/SUPPLIES		21 5-00-7203	POSTAGE	22.95
		=== VENDOR TOTALS ===	444.94			

PAGE: 11

PACKET: 00849 70616 AP

10/06/2016 9:06 AM

VENDOR SET: 01 ITY OF MAIZE AP

SEOUENCE : ALPHABETIC

DUE TO/FROM ACCOUNTS SUPPRESSED

ITM DATE GROSS P.O. #

DISCOUNT G/L ACCOUNT -----TD-----BANK CODE ------DESCRIPTION-------ACCOUNT NAME-- DISTRIBUTION _____

01-0288 WICHITA TRACTOR CO.

WICHITA WINWATER WORKS

I-WI43196 9/23/2016 PARTS FOR 1999 BACKHOE 21.84

DUE: 9/23/2016 DISC: 9/23/2016

1099: N PARTS FOR 1999 BACKHOE 02 5-00-8105

=== VENDOR TOTALS === 21.84

I-215958 9/30/2016 PART FOR FIRE HYDRANT LINE 592.97

> 1099: N DUE: 9/30/2016 DISC: 9/30/2016 21 5-00-8310 PART FOR FIRE HYDRANT LINE

=== VENDOR TOTALS === 592.97

01-0291 WILLIAM MCKINLEY

I-201610054654 10/04/2016 MILEAGE REIMBURSEMENT 110.70

DUE: 10/04/2016 DISC: 10/04/2016 MILEAGE REIMBURSEMENT

MILEAGE REIMBURSEMENT

=== VENDOR TOTALS ===

=== PACKET TOTALS ===

1099: N 01 5-10-6305

04 5-00-9929

MILEAGE/TRAVEL PARK IMPROVEMEN

Donna Clasen 20/6/2016

TRUCKS/HEAVY EQ

OTHER SUPPLIES

55.35

55.35

21.84

592.97

110.70

- 13 145.00 PW Medurals Bins - CIP - 5'330. D Zoile A Go Bonds. - 390. D - Zoile A Go Bonds. - 23,143 33 - MPBC Bond Payment

PACKET: 00861 116 AP

VENDOR SET: 01 __TY OF MAIZE AP

SEQUENCE : ALPHABETIC

DUE TO/FROM ACCOUNTS SUPPRESSED

ID		DESCRIPTION	GROSS DISCOUNT	P.O. # G/L ACCOUNT	ACCOUNT NAME	
	NCEPTS, INC.		========		========== ==========================	==========
I-295815	10/03/2016 AP	CLOUD STORAGE-PD DUE: 10/03/2016 DISC: 10/03/2016 CLOUD STORAGE-PD	100.00	1099: N 01 5-20-7502	PROFESSIONAL SE	100.00
		=== VENDOR TOTALS ===	100.00			
01-0323 ATLAS ELEC				=======================================	#======================================	
I-0016655	10/06/2016 AP	EAGLES NEST PUMP PARTS DUE: 10/06/2016 DISC: 10/06/2016 EAGLES NEST PUMP PARTS	140.00	1099: N 20 5-00-8109	ELECTRICAL EQUI	140.00
		=== VENDOR TOTALS ===	140.00			
	COMPANY, PA			=======================================	=======================================	==========
I-40103	10/13/2016 AP	EAGELS NEST PH2B STREETS DUE: 10/13/2016 DISC: 10/13/2016 EAGELS NEST PH2B STREETS	24,400.00	1099: N 05 5-00-7502	PROFESSIONAL SE	24,400.00
		=== VENDOR TOTALS ===	24,400.00	<u>~</u>		
	ON SOLUTIONS		=======================================		=======================================	
I-910823	10/06/2016 AP	BMP-9500 MOSS ROSE DUE: 10/06/2016 DISC: 10/06/2016 BMP-9500 MOSS ROSE	400.00	1099: N 02 5-00-8602	GROUNDS SUPPLIE	400.00
I-910824	10/06/2016 AP	BMP-3911 LILY COURT DUE: 10/06/2016 DISC: 10/06/2016 BMP-3911 LILY COURT	130.00	1099: N 02 5-00-8602	GROUNDS SUPPLIE	130.00
I-910825	10/06/2016 AP	BMP RESET-11326 WILKINSON CT DUE: 10/06/2016 DISC: 10/06/2016 BMP RESET-11326 WILKINSON CT	50.00	1099: N 02 5-00-8602	GROUNDS SUPPLIE	50.00
		=== VENDOR TOTALS ===	580.00			
=======================================	======= ENERAL STORES	======================================		************		==========
01-0056 CASEY'S G						

10/20/2016 10:51 AM

PACKET: 00861 116 AP

VENDOR SET: 01 __TY OF MAIZE AP

SEQUENCE : ALPHABETIC

DUE TO/FROM ACCOUNTS SUPPRESSED

ID		DESCRIPTION	GROSS DISCOUNT	P.O. # G/L ACCOUNT	ACCOUNT NAME	
01-0062 CENTRAL POW						
I-1061963	9/26/2016 AP	ANNUAL GENERATOR SERVICE DUE: 9/26/2016 DISC: 9/26/2016 ANNUAL GENERATOR SERVICE	2,960.37	1099: N 20 5-00-8109	ELECTRICAL EQUI	2,960.37
		=== VENDOR TOTALS ===	2,960.37			
	ST AID & SAF	======================================			=======================================	
I-5006133995	10/13/2016 AP	FIRST AID KIT REFILLS-PD/ADMI DUE: 10/13/2016 DISC: 10/13/2016 FIRST AID KIT REFILLS-PD/ADMIN FIRST AID KIT REFILLS-PD/ADMIN	218.34	1099: N 01 5-10-8603 01 5-20-8603	COMMODITIES COMMODITIES	117.07 101.27
		=== VENDOR TOTALS ===	218.34			
01-0071 CITY PRINT						
I-47130	10/12/2016 AP	HIGHLIGHTS PRINTING DUE: 10/12/2016 DISC: 10/12/2016 HIGHLIGHTS PRINTING	775.00	1099: N 01 5-10-7204	NEWSLETTER/PRIN	775.00
		=== VENDOR TOTALS ===	775.00	,	=======================================	
01-0072 CITYCODE F	INANCIAL, LL					
I-201610204699	10/03/2016 AP	2016A GO REF/IMPROVMENT BONDS DUE: 10/03/2016 DISC: 10/03/2016 2016A GO REF/IMPROVMENT BONDS 2016A GO REF/IMPROVMENT BONDS 2016A GO REF/IMPROVMENT BONDS	43,409.10	1099: N 76 5-00-7502 05 5-00-7502 05 5-00-7502	PROFESSIONAL SE PROFESSIONAL SE PROFESSIONAL SE	35,161.37 1,302.27 6,945.46
		=== VENDOR TOTALS ===	43,409.10			
01-0080 CS & S GRA		3#23 4 3#2# 2# 2#2#2#2#2#2#	=========			=========
I-158079	10/07/2016 AP	FALL FEST GIVEAWAYS DUE: 10/07/2016 DISC: 10/07/2016 FALL FEST GIVEAWAYS	177.35	1099: N 01 5-10-8603	COMMODITIES	177.35
I-158766	10/14/2016 AP	FALL FEST GIVEAWAYS DUE: 10/14/2016 DISC: 10/14/2016 FALL FEST GIVEAWAYS	214.85	1099: N 01 5-10-8603	COMMODITIES	214.85
		=== VENDOR TOTALS ===	392.20	-		

PACKET: 00861 '116 AP

VENDOR SET: 01 _TY OF MAIZE AP

SEQUENCE : ALPHABETIC

DUE TO/FROM ACCOUNTS SUPPRESSED

	-ID		DESCRIPTION	GROSS DISCOUNT	P.O. # G/L ACCOUNT	ACCOUNT NAME	
01-0086		SHING CO., IN	-=====================================			=======================================	
I-02-00	04183	10/03/2016 AP	AD-MAIZE HS SPORTS CALENDAR DUE: 10/03/2016 DISC: 10/03/2016 AD-MAIZE HS SPORTS CALENDAR	210.00	1099: N 01 5-80-7970	COMMUNITY SERVI	210.00
			=== VENDOR TOTALS ===	210.00			
01-0091		EALTH & ENVIRO					
I-20161	10204708	9/30/2016 AP	WATER SAMPLING TESTS-3RD QTR DUE: 9/30/2016 DISC: 9/30/2016 WATER SAMPLING TESTS-3RD QTR	353.00	1099: N 21 5-00-7111	LAB ANALYSIS	353.00
			=== VENDOR TOTALS ===	353.00			
01-0310		ARMACY OFFICE		:======:		=======================================	
I-2016	-07	10/12/2016 AP	EMPLOYEE HEALTH SCREEININGS DUE: 10/12/2016 DISC: 10/12/2016 EMPLOYEE HEALTH SCREEININGS	200.00	1099: N 01 5-10-7502	PROFESSIONAL SE	200.00 _
			=== VENDOR TOTALS ===	200.00			
01-0098		CK HEATING & A	======================================	=======================================		=======================================	=======================================
I-1135	146	10/11/2016 AP	FURNANCE SERVICE-CITY HALL DUE: 10/11/2016 DISC: 10/11/2016 FURNANCE SERVICE-CITY HALL	207,72	1099: N 01 5-40-7502	PROFESSIONAL SE	207.72
			=== VENDOR TOTALS ===	207.72			
01-0107		CORPORATED	=======================================	========			=======================================
I-00614	49660	9/29/2016 AP	PD UNIFORMS/EQUIPMENT DUE: 9/29/2016 DISC: 9/29/2016 PD UNIFORMS/EQUIPMENT PD UNIFORMS/EQUIPMENT	115.18	1099: N 01 5-20-8007 01 5-20-8111	UNIFORMS TOOLS/EQUIPMENT	74.90 40.28
I-0061	76979	10/04/2016 AP	UNIFORM PANTS-HERR DUE: 10/04/2016 DISC: 10/04/2016 UNIFORM PANTS-HERR	74.99	1099: N 01 5-20-8007	UNIFORMS	74.99
			=== VENDOR TOTALS ===	190.17			

PACKET: 00861 116 AP

VENDOR SET: 01 _TY OF MAIZE AP SEOUENCE : ALPHABETIC

DUE TO/FROM ACCOUNTS SUPPRESSED

1099: N

1099: N

1099: N

1099: N

20 5-00-8108

21 5-00-8310

21 5-00-8310

ITM DATE GROSS P.O. #

----TD-----BANK CODE ------DESCRIPTION-----DISCOUNT G/L ACCOUNT -- ACCOUNT NAME -- DISTRIBUTION

01-0317 GERALD GIEBLER

I-201610204716 10/19/2016 MILEAGE REIMBURSEMENT 18.90

DUE: 10/19/2016 DISC: 10/19/2016 1099: N 01 5-10-6305 MILEAGE REIMBURSEMENT

=== VENDOR TOTALS === 18.90

01-0115 HD SUPPLY WATERWORKS

10/04/2016 WATER SAMPLING SETTERS/PIPING I-G208045 275.00

DUE: 10/04/2016 DISC: 10/04/2016 WATER SAMPLING SETTERS/PIPING

10/06/2016 SAMPLING RESETTERS-WATER 1,750.00 DUE: 10/06/2016 DISC: 10/06/2016 SAMPLING RESETTERS-WATER

=== VENDOR TOTALS === 2,025.00

> 9/22/2016 ANNUAL MEMBERSHIP-VILLARREAL 125.00

> > DUE: 9/22/2016 DISC: 9/22/2016 1099: N

ANNUAL MEMBERSHIP-VILLARREAL 01 5-10-6301

=== VENDOR TOTALS === 125.00

J & J DRAINAGE PRODUCTS CO. 01-0404

I-73463 10/12/2016 CULVERT-124TH STREET

DUE: 10/12/2016 DISC: 10/12/2016

CULVERT-124TH STREET

=== VENDOR TOTALS ===

01-0128

I-G237718

I-201610204703

01-0124

I-8129917 10/13/2016 REBUILT MAIN WWTP PUMP 1,970.00 DUE: 10/13/2016 DISC: 10/13/2016

REBUILT MAIN WWTP PUMP

=== VENDOR TOTALS === 1,970.00

ORGANIZATION ME

PUMPS/MOTOR

MILEAGE/TRAVEL

PAGE:

125.00

1,970.00

18.90

City of Maize Kansas

997.50

PACKET: 00861 102116 AP

VENDOR SET: 01 TY OF MAIZE AP

SEQUENCE : ALP. BETIC

DUE TO/FROM ACCOUNTS SUPPRESSED

PAGE:

GROSS P.O. # BANK CODE ------DESCRIPTION-----DISCOUNT G/L ACCOUNT --ACCOUNT NAME-- DISTRIBUTION 01-0306 JEFF GREEP I-201610204715 10/14/2016 TRAVEL REIMBURSEMENT-KACE 170.05 DUE: 10/14/2016 DISC: 10/14/2016 1099: N TRAVEL REIMBURSEMENT-KACE 01 5-10-6305 MILEAGE/TRAVEL TRAVEL REIMBURSEMENT-KACE 01 5-10-6304 MEAL/LODGING AL Musico Code En Joncent === VENDOR TOTALS === 170.05 01-0511 JOLENE GRAHAM I-201610204710 9/21/2016 CPM-KU/TRAVEL REIMBURSEMENT 262.81 DUE: 9/21/2016 DISC: 9/21/2016 1099: N CPM-KU/TRAVEL REIMBURSEMENT 01 5-10-6305 MILEAGE/TRAVEL 237.85 CPM-KU/TRAVEL REIMBURSEMENT 01 5-10-6304 MEAL/LODGING AL 24.96 I-201610204711 10/05/2016 KU-CPM TRAVEL REIMBURSEMENT 365.55 DUE: 10/05/2016 DISC: 10/05/2016 1099: N KU-CPM TRAVEL REIMBURSEMENT 01 5-10-6305 MILEAGE/TRAVEL 176.10 KU-CPM TRAVEL REIMBURSEMENT 01 5-10-6304 MEAL/LODGING AL 189.45 === VENDOR TOTALS === 628.36 01-0146 KANSAS FIRE EQUIPMENT I-0437107 10/12/2016 FIRE EXT SERVICE-EMS STATION 37.50 DUE: 10/12/2016 DISC: 10/12/2016 1099: N FIRE EXT SERVICE-EMS STATION 01 5-40-7502 PROFESSIONAL SE 37.50 === VENDOR TOTALS === 37.50 01-0155 KANSAS STATE TREASURER

I-201610204712	10/19/2016	STATE COURT FEES-JULY	871.81				
	AP	DUE: 10/19/2016 DISC: 10/19/2016		109	9: N		
		STATE COURT FEES-JULY		12	5-00-7901	REINSTATEMENT C	162.00
		STATE COURT FEES-JULY		12	5-00-7902	STATE COURT TRA	16.50
		STATE COURT FEES-JULY		12	5-00-7905	STATE LAW ENF T	431.65
		STATE COURT FEES-JULY		12	5-00-7907	DUI SUPERVISORY	261.66
I-201610204713	10/19/2016	STATE COURT FEES-AUGUST	1,351.00				
	AP	DUE: 10/19/2016 DISC: 10/19/2016		109	99: N		
		STATE COURT FEES-AUGUST		12	5-00-7901	REINSTATEMENT C	175.50
		STATE COURT FEES-AUGUST		12	5-00-7902	STATE COURT TRA	25.00
		STATE COURT FEES-AUGUST		12	5-00-7905	STATE LAW ENF T	602.50
		STATE COURT FEES-AUGUST		12	5-00-7907	DUI SUPERVISORY	548.00
I-201610204714	10/19/2016	STATE COURT FEES-SEPTEMBER	826.22				
	AP	DUE: 10/19/2016 DISC: 10/19/2016		109	99: N		
		STATE COURT FEES-SEPTEMBER		12	5-00-7901	REINSTATEMENT C	162.00
		STATE COURT FEES-SEPTEMBER		12	5-00-7902	STATE COURT TRA	25.50
		STATE COURT FEES-SEPTEMBER		12	5-00-7905	STATE LAW ENF T	638.72

VENDOR SET: 01 TY OF MAIZE AP

SEQUENCE : ALPHABETIC

DUE TO/FROM ACCOUNTS SUPPRESSED

PAGE: PACKET: 00861 ?116 AP

ITM DATE GROSS P.O. # BANK CODE ------DESCRIPTION-----DISCOUNT G/L ACCOUNT --ACCOUNT NAME-- DISTRIBUTION KANSAS STATE TREASURER (** CONTINUED **) 01-0155 3,049.03 === VENDOR TOTALS === 01-0158 KANSASLAND TIRE I-090003 10/07/2016 TIRE REPAIR-2007 DURANGO 20.00 DUE: 10/07/2016 DISC: 10/07/2016 1099: N TIRE REPAIR-2007 DURANGO 02 5-00-8303 TIRES 20.00 === VENDOR TOTALS === 20.00 KILLIAN ELECTRICAL SERVICE, IN I-T16241-1 9/29/2016 LIGHTS REPAIR-WWTP 267.40 DUE: 9/29/2016 DISC: 9/29/2016 1099: N LIGHTS REPAIR-WWTP 20 5-00-8109 ELECTRICAL EOUI 267.40 === VENDOR TOTALS === 267.40 01-0166 L.B. SIGNS I-8527 10/19/2016 CITY BANNER 60.00 DUE: 10/19/2016 DISC: 10/19/2016 ' 1099: N CITY BANNER 01 5-10-8603 COMMODITIES 60.00 === VENDOR TOTALS === 60.00 01-0174 LEAGUE OF KANSAS MUNCIPALITIES I-16-2974 10/18/2016 REGIONAL SUPPER-STIVERS 25.00 " 1099: N AΡ DUE: 10/18/2016 DISC: 10/18/2016 REGIONAL SUPPER-STIVERS 01 5-01-6302 CONFERENCES/WOR 25.00 === VENDOR TOTALS === 25.00 01-0178 LOWE'S I-201610204709 10/02/2016 SUPPLIES 113.05 DUE: 10/02/2016 DISC: 10/02/2016 1099: N SUPPLIES 02 5-00-8508 113.05 GRINder === VENDOR TOTALS === 113.05

10/20/2016 10:51 AM PACKET: 00861 116 AP SEQUENCE : ALPHABETIC

VENDOR SET: 01 TY OF MAIZE AP

DUE TO/FROM ACCOUNTS SUPPRESSED

GROSS P.O. #

51.44

BANK CODE ------DESCRIPTION-----DISCOUNT G/L ACCOUNT --ACCOUNT NAME-- DISTRIBUTION

01-0534 MEL HAMBELTON FORD

I-591691 10/07/2016 SERVICE-2015 FORD F250 51.44 DUE: 10/07/2016 DISC: 10/07/2016

TTM DATE

SERVICE-2015 FORD F250

1099: N 02 5-00-8304

=== VENDOR TOTALS ===

01-0416

I-180516

I-223045

10/12/2016 SHELVES FOR PW BUILDING 31.80 I-97854 DUE: 10/12/2016 DISC: 10/12/2016 1099: N

SHELVES FOR PW BUILDING

02 5-00-8404

FACILITY REPAIR

31.80

=== VENDOR TOTALS === 31 80

0.1 - 1MISCELLANEOUS VENDOR

I-201610204701 10/17/2016 DYLAN NEWBY: CASH BOND REFUND 700.00 DUE: 10/17/2016 DISC: 10/17/2016 1099: N

DYLAN NEWBY: CASH BOND REFUND

01 5-30-9910

REFUND OF OVERP

700.00

10/17/2016 SID MAXWELL:LOT BUYBACK 600.00 I-201610204704 DUE: 10/17/2016 DISC: 10/17/2016

SID MAXWELL:LOT BUYBACK

1099: N 98 5-00-7530

CEMETERY PLOT B

1,300.00 === VENDOR TOTALS ===

> 9/30/2016 STREET SIGNS-MIKADO/LIBERTY 118.68

> > DUE: 9/30/2016 DISC: 9/30/2016 STREET SIGNS-MIKADO/LIBERTY

1099: N 02 5-00-8702

PERMANENT SIGNS

118.68

=== VENDOR TOTALS === 118.68

NEW DIRECTIONS BEHAVIORAL HEAL

NATIONAL SIGN COMPANY, INC.

8/26/2016 EMP ASSISTANCE PROGRAM DUE: 8/26/2016 DISC: 8/26/2016 EMP ASSISTANCE PROGRAM

322.50

1099: N

01 5-10-7502

PROFESSIONAL SE

322.50

=== VENDOR TOTALS ===

322.50

13,50 per employee per month Men 3months

Juality of LIFE Direction

Employee Support Sonex Council Supt

Agenda Backup Regular Jouncil Meeting Pinlancial 36 of November 21, 2016

City of Maize Kansas

10/20/2016 10:51 AM

PACKET: 00861 116 AP

VENDOR SET: 01 __TY OF MAIZE AP

SEQUENCE : ALPHABETIC

DUE TO/FROM ACCOUNTS SUPPRESSED

	ID		DESCRIPTION	GROSS DISCOUNT	P.O. # G/L ACCOUNT	ACCOUNT NAME	
01-0720	NueSynergy,						
I-N124	115	10/14/2016 AP	FSA ADMINISTRATOR SERVICES DUE: 10/14/2016 DISC: 10/14/2016 FSA ADMINISTRATOR SERVICES	101.00	1099: N 01 5-10-7502	PROFESSIONAL SE	101.00
			=== VENDOR TOTALS ===	101.00			
01-0200	O'REILLY AU		======================================		=======================================		=========
C-4598	8-242915	10/10/2016 AP	PRODUCT RETURN DUE: 10/10/2016 DISC: 10/10/2016 PRODUCT RETURN	0.60CF	1099: N 02 5-00-8104	AUTOMOTIVE	0.60CR
I-4598	3-242080	10/04/2016 AP	WIPER BLADES-CAR #1013 DUE: 10/04/2016 DISC: 10/04/2016 WIPER BLADES-CAR #1013	25.56	1099: N 01 5-20-8104	AUTOMOTIVE	25.56
I-4598	8-242911	10/10/2016 AP	PW VEHICLE SUPPLIES DUE: 10/10/2016 DISC: 10/10/2016 PW VEHICLE SUPPLIES PW VEHICLE SUPPLIES	20.47	1099: N 02 5-00-8106 02 5-00-8104	LAWN CARE EQUIP AUTOMOTIVE	15.10 5.37
I-4598	8-243937	10/17/2016 AP	PART FOR WWTP DUE: 10/17/2016 DISC: 10/17/2016 PART FOR WWTP	6.49	1099: N 20 5-00-8310	OTHER SUPPLIES	6.49
			=== VENDOR TOTALS ===	51.92			
01-0205	PAVING MAIN						
I-2500	01796	9/29/2016 AP	STREET STRIPING SUPPLIES DUE: 9/29/2016 DISC: 9/29/2016 STREET STRIPING SUPPLIES	125.00	1099: N 02 5-00-8603	COMMODITIES	125.00
I-2500	01824	10/03/2016 AP	CRACK SEAL /MARKING FLAGS DUE: 10/03/2016 DISC: 10/03/2016 CRACK SEAL /MARKING FLAGS CRACK SEAL /MARKING FLAGS CRACK SEAL /MARKING FLAGS CRACK SEAL /MARKING FLAGS	1,336.00	1099: N 02 5-00-8203 20 5-00-8310 21 5-00-8310	ASPHALT -HOT/CO OTHER SUPPLIES OTHER SUPPLIES	1,176.00 80.00 80.00

PACKET: 00861 116 AP

SEQUENCE : ALPHABETIC

DUE TO/FROM ACCOUNTS SUPPRESSED

ID		DESCRIPTION	GROSS DISCOUNT	P.O. # G/L ACCOUNT	ACCOUNT NAME	
	CORPORATION					=======================================
I-237016	10/06/2016 AP	ENVELOPES FOR UTILITY BILLS DUE: 10/06/2016 DISC: 10/06/2016 ENVELOPES FOR UTILITY BILLS ENVELOPES FOR UTILITY BILLS	721.21	1099: N 20 5-00-8004 21 5-00-8004	PRE-PRINTED FOR	360.61 360.60
		=== VENDOR TOTALS ===	721.21			
	UICK LUBE	_======================================				
I-26852	9/28/2016 AP	OIL CHANGE-CAR #512 DUE: 9/28/2016 DISC: 9/28/2016 OIL CHANGE-CAR #512	46.32	1099: N 01 5-20-8304	OIL CHANGES	46.32
		=== VENDOR TOTALS ===	46.32			
	WES, INC.		========	=======================================	======================================	
I-3301824381	10/03/2016 AP	POSTAGE MACHINE RENTAL DUE: 10/03/2016 DISC: 10/03/2016 POSTAGE MACHINE RENTAL	159.00	1099: N 01 5-10-7601	EQUPMENT RENTAL	159.00
=======================================	:===========	=== VENDOR TOTALS ===	159.00		=======================================	==========
01-0403 ROASTER J						
I-2064:1678184	10/14/2016 AP	COFFEE SERVICE-ADMIN DUE: 10/14/2016 DISC: 10/14/2016 COFFEE SERVICE-ADMIN	55.10	1099: N 01 5-10-8603	COMMODITIES	55.10
		=== VENDOR TOTALS ===	55.10			
	HUTCH-LINE					
I-392250.1	10/13/2016 AP	OFFICE SUPPLIES-PD DUE: 10/13/2016 DISC: 10/13/2016 OFFICE SUPPLIES-PD	19.48	1099: N 01 5-20-8005	OFFICE SUPPLIES	19.48
I-392733	10/18/2016 AP	OFFICE SUPPLIES-ADMIN DUE: 10/18/2016 DISC: 10/18/2016 OFFICE SUPPLIES-ADMIN	16.31	1099: N 01 5-10-8005	OFFICE SUPPLIES	16.31
		=== VENDOR TOTALS ===	35.79			

10/20/2016 10:51 AM

PACKET: 00861 116 AP

VENDOR SET: 01 .TY OF MAIZE AP

SEQUENCE : ALPHABETIC

DUE TO/FROM ACCOUNTS SUPPRESSED

A/P Direct Item Register PAGE: 10

ID		DESCRIPTION	GROSS DISCOUNT	P.O. # G/L ACCOUNT	ACCOUNT NAME	
01-0229 SAFETY-KL		======================================	========	==========	=======================================	
I-71528489	10/10/2016 AP	CLEANING SOLVENTS DUE: 10/10/2016 DISC: 10/10/2016 CLEANING SOLVENTS	200.60	1099: N 02 5-00-8403	GARAGE/SHOP EQU	200.60
		=== VENDOR TOTALS ===	200.60			
01-0233 SDK LABOR		***************************			=======================================	
I-201610204702	10/04/2016 AP	LAB TESTING-WWTP DUE: 10/04/2016 DISC: 10/04/2016 LAB TESTING-WWTP	1,114.00	1099: N 20 5-00-7008	WASTEWATER LABO	1,114.00
		=== VENDOR TOTALS ===	1,114.00			
	WER SALES		=========		_======================================	=======================================
I-201610204706	10/10/2016 AP	MOWER REPAIR DUE: 10/10/2016 DISC: 10/10/2016 MOWER REPAIR	724.77	1099: N 02 5-00-8106	LAWN CARE EQUIP	724.77
		=== VENDOR TOTALS ===	724.77			
	RUBBER STAMP	 & SEAL				
I-60174	10/12/2016 AP	"PAID" STAMP-FRONT DESK DUE: 10/12/2016 DISC: 10/12/2016 "PAID" STAMP-FRONT DESK	57.50	1099: N 01 5-10-8005	OFFICE SUPPLIES	57.50
		=== VENDOR TOTALS ===	57.50			
01-0252 THE CLARI				=======================================		54555555555555555555555555555555555555
I-62076	9/30/2016 AP	ORDIANCE #924 PUBLICATION DUE: 9/30/2016 DISC: 9/30/2016 ORDIANCE #924 PUBLICATION	104.00	1099: N 01 5-10-7205	LEGAL PUBLICATI	104.00
		=== VENDOR TOTALS ===	104.00			
	AUTOMOTIVE		*========	************	************	======================================
I-41475	10/04/2016 AP	OIL CHANGE-CHIEF'S TRUCK DUE: 10/04/2016 DISC: 10/04/2016 OIL CHANGE-CHIEF'S TRUCK	42.91	1099: N 01 5-20-8304	OIL CHANGES	42.91
		=== VENDOR TOTALS ===	42.91			

PACKET: 00861 ?116 AP

VENDOR SET: 01 TY OF MAIZE AP

SEQUENCE : ALPHABETIC

DUE TO/FROM ACCOUNTS SUPPRESSED

ID		DESCRIPTION	GROSS DISCOUNT	• •	ACCOUNT NAME	
01-0261 TRU GREE						
I-55038359	9/29/2016 AP	LAWN CONTROL-CEMETERY/CITY HA DUE: 9/29/2016 DISC: 9/29/2016 LAWN CONTROL-CEMETERY/CITY HAL LAWN CONTROL-CEMETERY/CITY HAL	807.90	1099: N 01 5-40-7701 98 5-00-7701	BUILDING/GROUND BUILDING/GROUND	207.90 600.00
		=== VENDOR TOTALS ===	807.90			
	RTS & EQUIPMEN	======================================	=======			
I-1301909	10/11/2016 AP	SERVICE-1997 DUMP TRUCK DUE: 10/11/2016 DISC: 10/11/2016 SERVICE-1997 DUMP TRUCK	235.00	1099: N 02 5-00-8105	TRUCKS/HEAVY EQ	235.00
		=== VENDOR TOTALS ===	235.00			
01-0266 UNI FIRS		=======================================		=======================================		
I-2400661042	10/11/2016 AP	UNIFORMS AND MATS DUE: 10/11/2016 DISC: 10/11/2016 UNIFORMS AND MATS	225.02	1099: N 01 5-40-7804 02 5-00-7804 20 5-00-7804 21 5-00-7804	UNIFORMS/MATS C UNIFORMS/MATS C UNIFORMS/MATS C UNIFORMS/MATS C	56.26 56.26 56.26 56.24
I-2400662532	10/18/2016 AP	UNIFORMS AND MATS DUE: 10/18/2016 DISC: 10/18/2016 UNIFORMS AND MATS UNIFORMS AND MATS UNIFORMS AND MATS UNIFORMS AND MATS	215.45	1099: N 01 5-40-7804 02 5-00-7804 20 5-00-7804 21 5-00-7804	UNIFORMS/MATS C UNIFORMS/MATS C UNIFORMS/MATS C UNIFORMS/MATS C	53.86 53.86 53.86 53.87
		=== VENDOR TOTALS ===	440.47		=======================================	=======================================
01-0269 UNUM PRO		·				
I-201610204700	10/12/2016 AP	LIFE, STD & AD & D PREMIUMS DUE: 10/12/2016 DISC: 10/12/2016 LIFE, STD & AD & D PREMIUMS	755.22	1099: N 01 5-80-5211	HEALTH/DENTAL/L	755.22
		=== VENDOR TOTALS ===	755.22	Market 1997		

A/P Direct Item Register

PAGE: 12

OTHER SUPPLIES

OTHER SUPPLIES

PRE-EMPLOYMENT

PRE-EMPLOYMENT

PRE-EMPLOYMENT

335.91

82.90

26.67

26.67

26.66

1,600.00

PACKET: 00861

116 AP

VENDOR SET: 01 __TY OF MAIZE AP

SEQUENCE : ALPHABETIC

DUE TO/FROM ACCOUNTS SUPPRESSED

TTM DATE GROSS P.O. #

BANK CODE ------DESCRIPTION----------ID-----DISCOUNT G/L ACCOUNT -- ACCOUNT NAME -- DISTRIBUTION

01-0270 USA BLUE BOOK

I-078261 10/05/2016 WWTP/WATER SUPPLIES 418.81

> DUE: 10/05/2016 DISC: 10/05/2016 1099: N WWTP/WATER SUPPLIES 20 5-00-8310

WWTP/WATER SUPPLIES

PRE-EMPLOYMENT PHYSICAL

=== VENDOR TOTALS === 418.81

_______ 01-0275 VIA CHRISTI OEM MAIZE ROAD

10/04/2016 PRE-EMPLOYMENT PHYSICAL 80.00 I-565120

> DUE: 10/04/2016 DISC: 10/04/2016 1099: N PRE-EMPLOYMENT PHYSICAL 02 5-00-7010 PRE-EMPLOYMENT PHYSICAL 20 5-00-7010

=== VENDOR TOTALS === 80.00

01-0284 WICHITA AREA BUILDERS ASSOCIAT

9/30/2016 AD FOR PARAD OF HOMES PROGRAM I-178801 1,600.00

DUE: 9/30/2016 DISC: 9/30/2016

AD FOR PARAD OF HOMES PROGRAM

=== VENDOR TOTALS ===

01-0291 WILLIAM MCKINLEY

I-201610204705 10/18/2016 MILEAGE REIMBURSEMENT 136.08

DUE: 10/18/2016 DISC: 10/18/2016 MILEAGE REIMBURSEMENT 01 5-10-6305 MILEAGE/TRAVEL 45.36 04 5-00-9929 MILEAGE REIMBURSEMENT PARK IMPROVEMEN 45.36 MILEAGE REIMBURSEMENT 02 5-00-6305 MILEAGE/TRAVEL 45.36

21 5-00-8310

21 5-00-7010

01 5-90-7981

1099: N

1099: N

=== VENDOR TOTALS === 136.08

96,416.16 === PACKET TOTALS ===